
Joseph James Forrester



And His Maps Of The Portuguese Douro



The custom-made clamshell box that houses the map wrapper, the Maps, and text volume measures 20" x 28.5" x 1.5" (50.75cm x 72.5cm x 3.75cm).

It is with considerable pleasure that The Port Lover's Library Announces the Publication of . . .

Joseph James Forrester and His Maps

Of The Portuguese Douro And Adjacent Country &

The Map Of The Wine District Of The Alto Douro

Together With

Forrester and The Douro By Richard Mayson Forrester's Maps of The Douro By Debbie Hall And Forrester The Delineator By Isaac Oelgart




Forrester's Map of the Portuguese Douro And Adjacent Country greatly reduced from almost 10 feet in length.



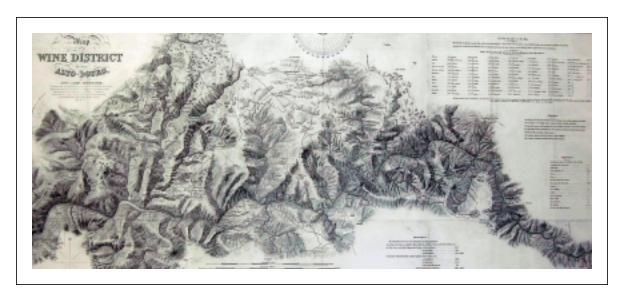
Open clamshell box showing the map wrapper, and gold foil stamped label.



Sir Richard Pakenham's copy presented to him by Jos. James Forrester. Pakenham served as envoy extraordinary and minister plenipotentiary at Lisbon.



The map wrapper moved aside to show the text volume in its recessed panel.



Forrester's map of the Wine District of the Alto Douro, greatly reduced.

Joseph James Forrester was more than a winemaker, artist, pioneer photographer and botanist, he was also a surveyor and cartographer. His legacy, more than any of his other avocations, is his map making. His "Great Map", *The Portuguese Douro and Adjacent Country*, is at once, both handsome and rare, indeed quite handsome and even rarer. Like all 'great' maps, it is historically significant as well. It can certainly be said that it is the crown jewel of Port Literature and most worthy of being reproduced in the spirit of the original.

Richard Mayson is an internationally-known writer and authority on the wines of Portugal, especially Ports and Madeira's. His works include; *Port and the Douro, Portugal's Wines and Wine Makers, Port In a Storm, The Story of Dow's 1798-1998, etc. Publisher's note: Thanks, Richard!*

Debbie Hall was formerly with the British Library Map Room and now with the Bodleian Library.

Isaac Oelgart is a publisher, rare book bibliographer, book collector, fine book maker, book designer and, as equally important, a Portonian.

Joseph James Forrester and His Maps

Of The Portuguese Douro And Adjacent Country



The Map Of The Wine District Of The Alto Douro

Together With

Forrester and The Douro By Richard Mayson Forrester's Maps of The Douro By Debbie Hall And Forrester The Delineator By Isaac Oelgart

The digital images of the maps were captured and prepared by Pre Tech Color of Hartford, Vermont

The text volume was digitally set in 11/13 pt Goudy Old Style by Lasting Impressions of White River Junction, Vermont.

The maps were printed on Mohawk Superfine paper by the Stinehour Press of Lunenburg, Vermont.

The text volume was offset printed on 80# Cougar by the Leahy Press of Montpelier, Vermont.

The text volumes were bound by New Hampshire Bindery of Concord, New Hampshire.

The gilt stamped labels were stamped by Gile Foil of Amherst, New Hampshire.

The clamshell boxes were made by Portfolio Box of Pawtucket, Rhode Island.

The project was conceived and designed by Isaac Oelgart.

The Port Lover's Library

Publishers of fine pamphlets and books on the great Port Wines of the Douro

162 Poverty Lane **②** Lebanon, New Hampshire **③** 03766 Tel: (603) 443 6159 **③** Cell: (603) 252-5135 **③** E-mail: the-pll@Valley.net

The primary mission of *The* Port Lover's Library is the greater glorification of all Vinho do Porto, or Port wine, and its Literature and the collecting thereof. To that end, *The* Port Lover's Library publishes a variety of attractive pamphlets and books of lasting value on the History, Production, Distribution, Enjoyment and Literature of Port Wine.

Thus, I am most pleased to offer . . .

Joseph James Forrester and His Maps of the Douro . . . in an edition that is strictly limited to 220 numbered sets, each set is initialed by the publisher.

The price is:	\$1,250.00 usd
	950.00 euros*

650.00 gbp*

An additional set of rolled maps are available to those who purchase the set for:

\$250.00 usd 185.00 euros* 125.00 gbp*

A very few sets of rolled maps alone are available for: \$600.00 usd

\$450.00 euros* \$305.00 gbp*

Joseph James Forrester and His Maps of the Douro... can be safely shipped anywhere in the world in its custom-made wooden shipping crate. Shipping and insurance is additional at cost. Payment by cash, check, bank draft, or wire transfer payable in usd, checks drawn on a US bank.

^{*} Price is subject to change due fluctuating currency.